Item

ITEM DETAILS			
Item ID:	102938 - MOC	Item Type:	Email
Date Created:	18/01/2023	Project ID:	
Date Captured:	20/01/2023	Sub Project ID:	
Item Format:	Electronic	Other Reference:	
Circulation:	Internal	Copies Sent To:	//
Subject:	Mail Memo - FW: Issues Alert - First and Last - 22.11.2022 [SI		hit by Recreational Fishing Vessel -
Function Term:	MARINE SAFETY SERVICES	Activity Term:	INCIDENT INVESTIGATION
Container Title:	MSC3636 -MSQ25525 - DCV Bounty Hunter 10804QC - Hit person in water	Container ID:	230/04036 [1]
ACTIONS & OW	NERSHIP		
Author:	John M Downes	Corporate Author:	
Author Title / Position:	Area Manager	Complaint Classification:	
Business Unit:	Cairns		
Action Officer:		2	
Home Location:	Compactus - personal ir	Last Movement Date:	20/01/2023
SECURITY & AC	CESS		
Security Classification:	OFFICIAL		
Security Access:	Unrestricted		
ADDITIONAL I	NFORMATION		
Description / I	Additional Info:		

DOCUMENT CONTENTS

FW: Issues Alert - Recreational Diver hit by Recreational Fishing Vessel - First and Last - 22.11.2022 [SEC=ØFFICIAL]

Subje FW: Issues Alert Recreational Diver hit by Recreational Fishing Vessel - First and ct Last - 22.11.2022 [SEC=OFFICIAL]

From John.M.Downes@msq.qld.gov.au

To Ellen C.Hatton@msq.qld.gov.au

Cc

Bcc

Sent 18/01/2023 7:38:16 AM

Attac hed



John Downes

Area Manager | Waterways Management (Cairns)

Maritime Safety Queensland Branch | Customer Services, Safety and Regulation Division | Department of Transport and Main Roads

Floor 1 | 100-106 Tingira Street | Portsmith Qld 4870

PO Box 1787 | Cairns Qld 4870

(07) 4052 7424 | M: NF

john.m.downes@msq.qld.gov.au

www.msq.qld.gov.au www.tmr.qld.gov.au

From: personal information

2@amsa.gov.au>

Sent: Monday, 16 January 2023 12:52 PM

To: John M Downes < John.M.Downes@msq.qld.gov.au>

Cc: cairns@amsa.gov.au1 <cairns@amsa.gov.au>

Subject: RE: Issues Alert - Recreational Diver hit by Recreational Fishing Vessel - First and Last -

22.11.2022 [SEC=OFFICIAL]

OFFICIAL

G'day John,

I have further investigated this matter and the Owner and Master of the DCV observed -

- No dive flag 'alpha' was being displayed by the recreational vessel or on the spearfisher(s) surface dive buoys
- There was a third person on the recreational vessel that could have alerted (hand-signals or radio) the DCV to the presence of divers in the water – who were some distance away from their vessel
- They asked whether MSQ would be following-up with the recreational vessel Owner

I would like to investigate offences that may have been committed by the owner/master of the recreational vessel under the provisions of Marine Order 30, which gives effect to the Collision Regulations. Unfortunately Section 12 of Navigation Act 2012 provides that:

12 Provisions that give effect to various conventions

A provision of this Act that gives effect to a provision of:

- (a) the Safety Convention; or
- (b) the Prevention of Pollution Convention; or
- (c) the Prevention of Collisions Convention (in relation to an area other than the high seas); or

(ca) the Maritime Labour Convention;

does not apply in relation to a domestic commercial vessel, or a recreational vessel that has Australian nationality, when the vessel is in an area if:

(d) a provision of the Marine Safety (Domestic Commercial Vessel) National Law gives effect to that provision of the Convention in relation to that vessel when it is in that area; or (e) if paragraph (d) does not apply—a provision of a law of a State or the Northern Territory gives effect to that provision of the Convention in relation to that vessel when it is in that

area.

In this case I believe the incident occurred in an area to which the provisions of the Transport Operations (Marine Safety) Act 1994 applied (TOMSA). Section 211 of the TOMSA gives effect to the Collision Regulations.

As you are aware most of the provisions of the National Law do not apply to recreational vessels or Queensland Regulated ships. So unfortunately in this case the legislation precludes me from investigating whether the recreational vessel master/owner has breached the provisions of the collision regulations. In light of this barrier to me investigating this matter further, can you advise by return email if MSQ will conduct an investigation into the incident and provide AMSA with the outcome?

Regards.

personal informat

MARINE INSPECTOR OPERATIONS | NORTH AUSTRALIAN MARITIME SAFETY AUTHORITY

Suite 3 Level 2 <u>88 Abbott Street Cairns QLD 4870</u> PO BOX 899, Cairns QLD 4870

p <u>+61 7 3001 6891</u> | m

e personal i @amsa.gov.au | www.amsa.gov.au

Facebook | Twitter | LinkedIn SAFE AND CLEAN SEAS, SAVING LIVES

In the spirit of reconciliation the Australian Maritime Safety Authority acknowledges the Traditional Custodians of country throughout Australia and their connections to land, sea and community. We pay our respect to their elders past and present and extend that respect to all Aboriginal and Torres Strait Islander peoples.

From: John M Downes < John.M.Downes@msq.gld.gov.au>

Sent: Monday, 5 December 2022 1:09 PM

To: personal information @amsagov.au>

Subject: RE: Issues Alert - Recreational Diver hit by Recreational Fishing Vessel - First and Last - 22.11.2022 [SEC=OFFICIAL]

No sorry mate we have not followed up as no vessel involved the water police have his contact details I think

John Downes

Area Manager | Waterways Management (Cairns)

Maritime Safety Queensland Branch | Customer Services, Safety and Regulation Division | Department of Transport and Main Roads

Floor 1 | 100-106 Tingira Street | Portsmith Qld 4870

PO Box 1787 | Cairns Old 4870

(07) 4052 7424 Ni NR

john.m.dov/nes@msq.qld.gov.au

www.msq.qld.gov.au www.tmr.qld.gov.au

From: personal information

@amsa.gov.au>

Sent: Monday, 5 December 2022 9:07 AM

To: John M Downes < John.M.Downes@msq.qld.gov.au >

Cc: cairns@amsa.gov.au1 <cairns@amsa.gov.au>

Subject: FW: Issues Alert - Recreational Diver hit by Recreational Fishing Vessel - First and Last - 22.11.2022 [SEC=OFFICIAL]

OFFICIAL

G'day John,

Hope you're well mate.

I am inspecting/investigating Bounty Hunter this Wednesday.

Any update regarding the recreational vessel / parties involved ?

Regards.

personal inform

MARINE INSPECTOR
OPERATIONS | NORTH
AUSTRALIAN MARITIME SAFETY AUTHORITY

Facebook | Twitter | LinkedIn SAFE AND CLEAN SEAS, SAVING LIVES

In the spirit of reconciliation the Australian Maritime Safety Authority acknowledges the Traditional Custodians of country throughout Australia and their connections to land, sea and community. We pay our respect to their elders past and present and extend that respect to all Aboriginal and Torres Strait Islander peoples.

From: personal informationamsa.gov.au>

Sent: Wednesday, 23 November 2022 8:55 AM

To: Guest John Downes (Maritime Safety Queenland) < john.m.downes@msq.qld.gov.au > personal informatio amsa.gov.au >

Cc: Cairns < Cairns@amsa.gov.au>

Subject: RE: Issues Alert - Recreational Diver hit by Recreational Fishing Vessel - First and Last - 22.11.2022 [SEC=OFFICIAL]

OFFICIAL

Thanks John,

We have spoken to the Bounty Hunter owner and master. Have you managed to make contact with the recreational vessel master or owner. The initial information indicates that the recreational vessel was not displaying the diving flag and the divers were a far distance from their drifting vessel.

Regards

personal :

PORT MARINE SURVEYOR
OPERATIONS | NORTH
AUSTRALIAN MARITIME SAFETY AUTHORITY

Suite 3 Level 2 88 Abbott Street Cairns QLD 4870

PO BOX 899, Cairns QLD 4870

p <u>+61 7 3001 6881</u> | m

e persona@amsa.gov.au | www.amsa.gov.au

Facebook | Twitter | LinkedIn SAFE AND CLEAN SEAS, SAVING LIVES

In the spirit of reconciliation the Australian Maritime Safety Authority acknowledges the Traditional Custodians of country throughout Australia and their connections to land, sea and community. We pay our respect to their elders past and present and extend that respect to all Aboriginal and Torres Strait Islander peoples.

From: John M Downes < John.M.Downes@msq.qld.gov.au>

Sent: Tuesday, 22 November 2022 3:42 PM

To: personal informati@amsa.gov.au> personal information @amsa.gov.au>

Subject: FW: Issues Alert - Recreational Diver hit by Recreational Fishing Vessel - First and Last -

22.11.2022

FYI if it has not been reported to you guys

Cheers

John Downes

Area Manager | Waterways Management (Cairns)

Maritime Safety Queensland Branch | Customer Services, Safety and Regulation Division | Department of Transport and Main Roads

Floor 1 | 100-106 Tingira Street | Portsmith Qld 4870

PO Box 1787 | Cairns Old 4870

(07) 4052 7424 | M:

NR

john.m.downes@msq.qld.gov.au

www.msq.qld.gov.au www.tmr.qld.gov.au

From: VTSCairns < VTSCairns@msq.qld.gcv.au>
Sent: Tuesday, 22 November 2022 12:34 PM

To: MSQ.IssuesAlert < MSQ.IssuesAlert@tmr.qld.gov.au>

Cc: RHMCairns < Cairns. Maritime@msq.qld.gov.au >; VTSCairns < VTSCairns@msq.qld.gov.au >

Subject: Issues Alert - Recreational Diver hit by Recreational Fishing Vessel - First and Last -

22.11.2022

Good afternoon,

Please see attached - Issues Alert - Recreational Diver hit by Recreational Fishing Vessel - First and Last - 22.11.2022

Regards

Michael Bunting

DUTY VTSO

Vessel Traffic Service Operator | Maritime Operations (Cairns)

Maritime Safety Queensland | Department of Transport and Main Roads

Floor 1 | Cairns - Portsmith Marine Operations | 100-106 Tingira Street | Portsmith Qld 4870

PO Box 1787 | Cairns Qld 4870

P: (07) 40527470 | F: (07) 40527460

M NR

E: vtscairns@msq.qld.gov.au W: www.msq.qld.gov.au

WARNING: This email (including any attachments) may contain legally privileged, confidential or private information and may be protected by copyright. You may only use it if you are the person(s) it was intended to be sent to and if you use it in an authorised way. No one is allowed to use, review, alter, transmit, disclose, distribute, print or copy this email without appropriate authority.

If this email was not intended for you and was sent to you by mistake, please telephone or email me immediately, destroy any hard copies of this email and delete it and any copies of it from your computer system. Any right which the sender may have under copyright law, and any legal privilege and confidentiality attached to this email is not waived or destroyed by that mistake.

It is your responsibility to ensure that this email does not contain and is not affected by computer viruses, defects or interference by third parties or replication problems (including incompatibility with your computer system).

Opinions contained in this email do not necessarily reflect the opinions of the Department of Transport and Main Roads, or endorsed organisations utilising the same infrastructure.

If you have received this transmission in error please note that error does not constitute waiver of any confidentiality, privilege or copyright in respect of information in the E-mail or attachments and any use of this material is prohibited. Please notify the sender by return email and delete all copies of this transmission and attachments.

If you have received this transmission in error please note that error does not constitute waiver of any confidentiality, privilege or copyright in respect of information in the E-mail or attachments and any use of this material is prohibited. Please notify the sender by return email and delete all copies of this transmission and attachments.

Item

ITEM DETAILS			
Item ID:	102939 - MOC	Item Type:	Email
Date Created:	18/01/2023	Project ID:	
Date Captured:	20/01/2023	Sub Project ID:	
Item Format:	Electronic	Other Reference:	
Circulation:	Internal	Copies Sent To:	//
Subject:	Mail Memo - FW: Issues Alert - First and Last - 22.11.2022 [SI		hit by Recreational Fishing Vessel -
Function Term:	MARINE SAFETY SERVICES	Activity Term:	INCIDENT INVESTIGATION
Container Title:	MSC3636 -MSQ25525 - DCV Bounty Hunter 10804QC - Hit person in water	Container ID:	230/04036 [1]
ACTIONS & OW	NERSHIP		
Author:	John M Downes	Corporate Author:	
Author Title / Position:	Area Manager	Complaint Classification:	\triangleright
Business Unit:	Cairns		
Action Officer:	_	1	
Home Location:	Compactus - personal in	Last Movement Date:	20/01/2023
SECURITY & AC	CESS		
Security Classification:	OFFICIAL		
Security Access:	Unrestricted		
ADDITIONAL II	NFORMATION		
Description / /	Additional Info:		

DOCUMENT CONTENTS

hed

FW: Issues Alert - Recreational Diver hit by Recreational Fishing Vessel - First and Last - 22.11.2022 [SEC=ØFFICIAL]

Subje FW: Issues Alert - Recreational Diver hit by Recreational Fishing Vessel - First and ct Last - 22.11.2022 [SEC=OFFICIAL]

From John.M.Downes@msq.qld.gov.au

To Ellen C.Hatton@msq.qld.gov.au

Cc

Bcc

Sent 18/01/2023 7:31:03 AM

Attac





image001.png

image002.jpg 'BOUNTY HUNTER' - AMSA Form 19 (25112022).PDF



MARINE INCIDENT- COMMERCIAL VESSEL BOUNTY HUNTER V RECREATIONAL DIVER.msg



Incident Report - Cairns - Recreational Diver hit by Recreational Fishing Vessel - 22.11.2022.mag

Can we discuss try to work out what to do with this

John Downes

Area Manager | Waterways Management (Cairns)

Maritime Safety Queensland Branch | Customer Services, Safety and Regulation Division | Department of Transport and Main Roads

Floor 1 | 100-106 Tingira Street | Portsmith Qld 4870

PO Box 1787 | Cairns Qld 4870

(07) 4052 7424 | M:

NF

john.m.downes@msq.qld.gov.au

www.msq.qld.gov.au www.tmr.qld.gov.au

From: personal information

@amsa.gov.au>

Sent: Tuesday, 17 January 2023 10:17 AM

To: John M Downes < John.M.Downes@msq.qld.gov.au>

Cc: cairns@amsa.gov.au1 < cairns@amsa.gov.au>

Subject: FW: Issues Alert - Recreational Diver hit by Recreational Fishing Vessel - First and Last -

22.11.2022 [SEC=OFFICIAL]

OFFICIAL

G'day John,

Background information as requested.

Regards.

personal informat:

MARINE INSPECTOR

OPERATIONS | NORTH

AUSTRALIAN MARITIME SAFETY AUTHORITY

Suite 3 Level 2 88 Abbott Street Cairns QLD 4870

PO BOX 899, Cairns QLD 4870

p <u>+61 7 3001 6891</u> | m

e personal i@amsa.gov.au|www.amsa.gov.au

Facebook | Twitter | LinkedIn

SAFE AND CLEAN SEAS, SAVING LIVES

In the spirit of reconciliation the Australian Maritime Safety Authority acknowledges the Traditional Custodians of country throughout Australia and their connections to land, sea and community. We pay our respect to their elders past and present and extend that respect to all Aboriginal and Torres Strait Islander peoples.

From: personal info

Sent: Monday, 16 January 2023 12:52 PM

To: John M Downes < John.M.Downes@msq.qld.gov.au>

Cc: Cairns < Cairns@amsa.gov.au>

Subject: RE: Issues Alert - Recreational Diver hit by Recreational Fishing Vessel - First and Last -

22.11.2022 [SEC=OFFICIAL]

OFFICIAL

G'day John,

I have further investigated this matter and the Owner and Master of the DCV observed -

- No dive flag 'alpha' was being displayed by the recreational vessel or on the spearfisher(s) surface dive buoys
- There was a third person on the recreational vessel that could have alerted (hand-signals or radio) the DCV to the presence of divers in the water – who were some distance away from their vessel
- They asked whether MSQ would be following-up with the recreational vessel Owner

I would like to investigate offences that may have been committed by the owner/master of the recreational vessel under the provisions of Marine Order 30, which gives effect to the Collision Regulations. Unfortunately Section 12 of Navigation Act 2012 provides that:

12 Provisions that give effect to various conventions

A provision of this Act that gives effect to a provision of:

- (a) the Safety Convention; or
- (b) the Prevention of Pollution Convention; or
- (c) the Prevention of Collisions Convention (in relation to an area other than the high seas); or
- (ca) the Maritime Labour Convention;

does not apply in relation to a domestic commercial vessel, or a recreational vessel that has Australian nationality, when the vessel is in an area if:

(d) a provision of the Marine Safety (Domestic Commercial Vessel) National Law gives effect to that provision of the Convention in relation to that vessel when it is in that area; or (e) if paragraph (d) does not apply—a provision of a law of a State or the Northern Territory gives effect to that provision of the Convention in relation to that vessel when it is in that area.

In this case I believe the incident occurred in an area to which the provisions of the Transport Operations (Marine Safety) Act 1994 applied (TOMSA). Section 211 of the TOMSA gives effect to the Collision Regulations.

As you are aware most of the provisions of the National Law do not apply to recreational vessels or Queensland Regulated ships. So unfortunately in this case the legislation precludes me from investigating whether the recreational vessel master/owner has breached the provisions of the collision regulations. In light of this barrier to me investigating this matter further, can you advise by return email if MSQ will conduct an investigation into the incident and provide AMSA with the outcome?

Regards.

personal informat

MARINE INSPECTOR
OPERATIONS | NORTH
AUSTRALIAN MARITIME SAFETY AUTHORITY

Suite 3 Level 2 88 Abbott Street Cairns QLD 4870

PO BOX 899, Cairns QLD 4870

p<u>+61 7 3001 6891</u> | m

e personal in@amsa.gov.au | www.amsa.gov.au

Facebook | Twitter | LinkedIn SAFE AND CLEAN SEAS, SAVING LIVES

In the spirit of reconciliation the Australian Maritime Safety Authority acknowledges the Traditional Custodians of country throughout Australia and their connections to land, sea and community. We pay our respect to their elders past and present and extend that respect to all Aboriginal and Torres Strait Islander peoples.

From: John M Downes < John.M.Downes@msq.qld.gov.au>

Sent: Monday, 5 December 2022 1:09 PM

To: personal information @amsa.gov.au>

Subject: RE: Issues Alert - Recreational Diver hit by Recreational Fishing Vessel - First and Last -

22.11.2022 [SEC=OFFICIAL]

No sorry mate we have not followed up as no vessel involved the water police have his contact details I think

John Downes

Area Manager | Waterways Management (Cairns)

Maritime Safety Queensland Branch | Customer Services, Safety and Regulation Division | Department of Transport and Main Roads

Floor 1 | 100-106 Tingira Street | Portsmith Qld 4870

PO Box 1787 | Cairns Qld 4870

(07) 4052 7424 | M:

NR

john.m.downes@msq.qld.gov.au

www.msq.qld.gov.au www.tmr.qld.gov.au

From: personal information

@amsa.gov.au>

Sent: Monday, 5 December 2022 9:07 AM

To: John M Downes < <u>John.M.Downes@msq.qld.gov.au</u>>

Cc: cairns@amsa.gov.au1 <cairns@amsa.gov.au>

Subject: FW: Issues Alert - Recreational Diver hit by Recreational Fishing Vessel - First and Last -

22.11.2022 [SEC=OFFICIAL]

OFFICIAL

G'day John,

Hope you're well mate.

I am inspecting/investigating Bounty Hunter this Wednesday.

Any update regarding the recreational vessel / parties involved ?

Regards.

personal informat

MARINE INSPECTOR OPERATIONS | NORTH

AUSTRALIAN MARITIME SAFETY AUTHORITY

Suite 3 Level 2 88 Abbott Street Cairns QLD 4870 PO BOX 899, Cairns QLD 4870

p <u>+61 7 3001 6891</u> | m

e personal in@amsa.gov.au www.amsa.gov.au

Facebook | Twitter | LinkedIn SAFE AND CLEAN SEAS, SAVING LIVES

In the spirit of reconciliation the Australian Maritime Safety Authority acknowledges the Traditional Custodians of country throughout Australia and their connections to land, sea and community. We pay our respect to their elders past and present and extend that respect to all Aboriginal and Torres Strait Islander peoples.

From: personal informati Damsa.gov.au>

Sent: Wednesday, 23 November 2022 8:55 AM

To: Guest John Downes (Maritime Safety Queenland) < john.m.downes@msq.qld.gov.au> persona

personal information pamsa.gov.au>

Cc: Cairns < Cairns@amsa.gov.au>

Subject: RE: Issues Alert - Recreational Diver hit by Recreational Fishing Vessei - First and Last - 22.11.2022 [SEC=OFFICIAL]

OFFICIAL

Thanks John,

We have spoken to the Bounty Hunter owner and master. Have you managed to make contact with the recreational vessel master or owner. The initial information indicates that the recreational vessel was not displaying the diving flag and the divers were a far distance from their drifting vessel.

Regards

personal infor

PORT MARINE SURVEYOR
OPERATIONS | NORTH
AUSTRALIAN MARITIME SAFETY AUTHORITY

Suite 3 Level 2 88 Abbott Street Caims OLD 4870
PO BOX 899, Cairns QLD 4870
p +61 7 3001 6881 | m
e person@amsa.gov.au | www.amsa.gov.au

Facebook | Twitter | Linkedin SAFE AND CLEAN SEAS, SAVING LIVES

In the spirit of reconciliation the Australian Maritime Safety Authority acknowledges the Traditional Custodians of country throughout Australia and their connections to land, see and community. We pay our respect to their elders past and present and extend that respect to all Aboriginal and Torres Strait Islander peoples.

From: John M Downes < John.M.Downes@msq.qld.gov.au >

Sent: Tuesday, 22 November 2022 3:42 PM

To personal informati @amsa.gov.au>; personal information @amsa.gov.au>

Subject: FW: Issues Alert - Recreational Diver hit by Recreational Fishing Vessel - First and Last - 22.11.2022

FYI if it has not been reported to you guys Cheers

John Downes

Area Manager | Waterways Management (Cairns)

Maritime Safety Queensland Branch | Customer Services, Safety and Regulation Division | Department of Transport and Main Roads

Floor 1 | 100-106 Tingira Street | Portsmith Qld 4870

PO Box 1787 | Cairns Qld 4870

(07) 4052 7424 | M:

john.m.downes@msq.qld.gov.au

www.msq.qld.gov.au www.tmr.qld.gov.au

From: VTSCairns < VTSCairns@msq.qld.gov.au> Sent: Tuesday, 22 November 2022 12:34 PM

To: MSQ.IssuesAlert < MSQ.IssuesAlert@tmr.qld.gov.au >

Cc: RHMCairns < Cairns. Maritime@msq.qld.gov.au >; VTSCairns < VTSCairns@msq.qld.gov.au > Subject: Issues Alert - Recreational Diver hit by Recreational Fishing Vessel - First and Last -

22.11.2022

Good afternoon,

Please see attached - Issues Alert - Recreational Diver hit by Recreational Fishing Vessel - First and Last - 22.11.2022

Regards

Michael Bunting

DUTY VTSO

Vessel Traffic Service Operator | Maritime Operations (Cairns) Maritime Safety Queensland | Department of Transport and Main Roads

Floor 1 | Cairns - Portsmith Marine Operations 100-106 Tingira Street | Portsmith Qld 4870

PO Box 1787 | Cairns Qld 4870

P: (07) 40527470 | F: (07) 40527460

M

E: vtscairns@msq.qld.gov.au W: www.msq.qld.gov.au

WARNING: This email (including any attachments) may contain legally privileged, confidential or private information and may be protected by copyright. You may only use it if you are the person(s) it was intended to be sent to and if you use it in an authorised way. No one is allowed to use, review, alter, transmit, disclose, distribute, print or copy this email without appropriate authority.

If this email was not intended for you and was sent to you by mistake, please telephone or email me immediately, destroy any hard copies of this email and deleie it and any copies of it from your computer system. Any right which the sender may have under copyright law, and any legal privilege and confidentiality attached to this email is not waived or destroyed by that mistake.

It is your responsibility to ensure that this email does not contain and is not affected by computer viruses, defects or interference by third parties or replication problems (including incompatibility with your computer system).

Opinions contained in this email do not necessarily reflect the opinions of the Department of Transport and Main Roads, or endorsed organisations utilising the same infrastructure.

If you have received this transmission in error please note that error does not constitute waiver of any confidentiality, privilege or copyright in respect of information in the E-mail or attachments and any use of this material is prohibited. Please notify the sender by return email and delete all copies

of this transmission and attachments.

If you have received this transmission in error please note that error does not constitute waiver of any confidentiality, privilege or copyright in respect of information in the E-mail or attachments and any use of this material is prohibited. Please notify the sender by return email and delete all copies of this transmission and attachments.



INCIDENT REPORT

NOTE: This form must be sent to reports@amsa.gov.au by the Owner, Operator or Master within 72 hours of the incident. Find out more about incident reporting and your reporting obligations at https://www.amsa.gov.au/marine-incident-reporting-0
For pollution reporting, please visit https://www.amsa.gov.au/marine-environment/marine-pollution/general-marine-pollution-reporting-0

PART A: VESSEL INFORM		PART C: WHAT HAPPENED?
Vessel name	Flag	Describe Who, What, When, Where, How the incident occurred.
IMO number (if applicable)	Unique identifier (if applicable)	
Master	(speakers)	
Operator/Company name		
Responsible person		
Contact details		
Domestic commercial vessel (please Class: 1 2 0 Department of the Domestic Commercial vessel (please Class: 1 B Ext	e tick if applicable) 3 4 B C C C Rest D E	
PART B: INCIDENT DETA	AILS	· · ·
Date	Time Local: UTC:	
Voyage From:	То:	
Location description		
Lat	Long	(V) [~]
Weather		
Visibility Good Moderate F	Poor Unknown	
Number of Persons on board Crew: Passengers	S: Other:	
Vessel activity at the time of		PART D: WHAT WERE THE CAUSES?
	thed Towing	Please state why you think the incident happened?
	1 101111197 0111000011119	
	ng towed Other (specify):	
Pilot on board? Yes No Cargo on board? Yes No	<i>P</i> ———	
Cargo on board?	(107	
Cargo type:	ck as relevant)	
Occurrence Type (please tid		ant l
Illness	Foundering/sinking/presumed	USL
Death	Listing/capsize	
Medical evacuation	Flooding Fire/smoke	
Person overboard with lifejacket		s
Person overboard without lifejacke		
Equipment/machinery failure	MARPOL issues	
Contact with something other than a vessel	Near miss/ Dangerous occurrence	
Collision with another vessel	Other (specify below):	
Grounding	Tana. (opening solow).	
Damage		
Disabled	RTI_3281 E	Page 14 of 34

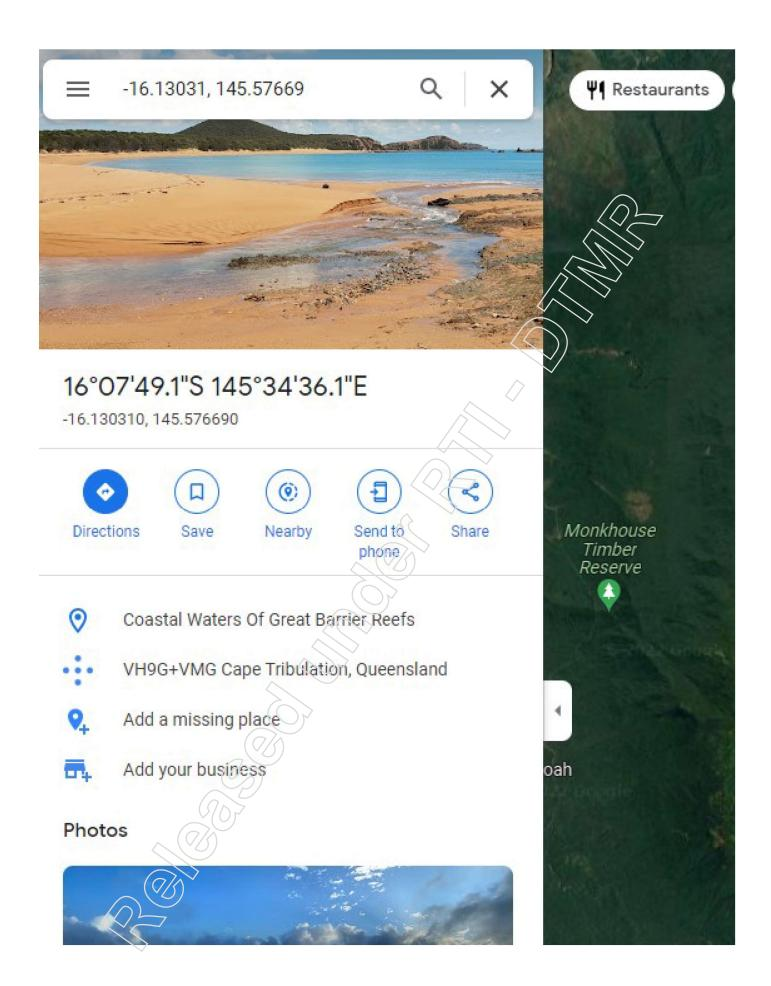
PART E: WHAT ARE THE A Please state what has been don				?		
	The second secon					
					<i>></i>	
PART F: ADDITIONAL COI Include any documentation or ph		INGS				
			$\langle \rangle$	~		
			, ×			
			>			
	\$					
		$\bigcirc >$				
PART G: DETAILS OF PER	RSON COMPLETING THE	REPORT				
Name		Rank/Role				
Contact details			Signature NR			
Phone:	Email:				1 1	
For information about how we co www.amsa.gov.au/privacy	ollect, use and disclose your pe	rsonal informatio	n, please visit the	AMSA privacy	policy at	
	(P)					
	(707					

PART H: AFFECTED PERSON (if relevant) Please complete the following for each affected person

Number of persons affected	Incident occurred while on duty?	
	Yes No	
Name	Gender	Australian resident?
		Yes No
Address	Nationality	Date of birth
Postdodo	T (0-0 (1): (0-1	G D D D D
Rank/role	Type of CoC / Licence / Grade	Seafarer ID/PIN
Hours on duty	Type of Injury or Illness	
Time on: Time off:		
Date left ship	Expected period of incapacity	7
		~
Treatment given		
	$\langle \langle \rangle \rangle$	
	^	
Number of persons affected	Incident equipmed white an district	
Number of persons affected	Incident occurred while on duty?	
	Yes No	I A
Name	Gender	Australian resident?
	(A)	☐ Yes ☐ No
Address	Nationality	Date of birth
Rank/role	Type of CoC / Licence / Grade	Seafarer ID/PIN
Hours on duty	Type of Injury or Illness	
Time on: Time off:	Trype of injury of infector	
	Expected period of incapacity	
Date left ship	Texpected period of incapacity	
Treatment given	ř	
Treatment given		
2		
Number of persons affected	Incident occurred while on duty?	
	Yes No	
Name	Gender	Australian resident?
		Yes No
Address	Nationality	Date of birth
Address	Nationality	Date of birti
<u> </u>		
Rank/role	Type of CoC / Licence / Grade	Seafarer ID/PIN
(0/6)		
Hours on duty	Type of Injury or Illness	
Time on:		
Date left ship	Expected period of incapacity	
Treatment given	1	

Ellen C Hatton

From:	personal information	@police.qld.gov.au>	
Sent:	Wednesday, 23 November 2	022 9:49 AM	
To:	personal @amsa.gov.au		
Subject:	MARINE INCIDENT- COMMI	ercial vessel "Bounty Hun	TER" V RECREATIONAL
	DIVER		
Hi Alan,			
As discussed, below are the deta Axon Body Worn Camera footage the footage if you require it.			sel details for your info. MR I can get
Please see below details from inc	cident today off Opal Reef.		
Both BWC footage recorded of P	ort Douglas Police officers	ersonal information	
Time – 9.15-09.20am 22/11/2022 Location -16.13031 145.57669	2		
	NR		– Doing about 14
knots, observed a diver float in tl		out of gear. Saw the two free	_
back, helped them on to the boa		 	and the second s
, , , , , , , , , , , , , , , , , , , ,	,	}	,,
	NR	– Was rigging up a fis	hing rod, heard the
engines back off. Saw a float in tl	he water, then saw two free o	. ~	
the boat, NR cut away the floa			, , ,
,			
NR on Bounty Hunter –			
2 nd Vessel – persona –			
2 nd Vessel – persona –			
On vessel many and			
On vessel persona			
In water with injured party —			
in water with injured party			
was approximately 15m/rs	Funder water and saw the ini	ured party kick off the bottom	of the hull then his arm
get hit by the prop on the vessel	/ / /	area party kick on the botton	Tor the nail, then his arm
get int by the proport the vessel	Sie Bounty Hunter :		
Injured party - personal inform	mation		
Below map off google.			



Any queries mate, you call reach us on our Water Police Duty Mobile



personal infor Senior Constable, 18238

Water Police Officer Water Police Cairns Specialist Services Group **Operations Support Command** QUEENSLAND POLICE SERVICE

Contact phone 07 40507600 I 100-106 Tingira Street, Portsmith Q

4870

Email: personal info @police.qld.gov.au









Our values are at the core of who we are and what we do each day

CONFIDENTIALITY: The information contained in this electronic mail message and any electronic files attached to it may be confidential information, and may also be the subject of legal professional privilege and/or public interest immunity. If you are not the intended recipient you are required to delete it. Any use, disclosure or copying of this message and any attachments is unauthorised. If you have received this electronic message in error, please inform the sender or contact 1300.psaict@police.qld.gov.au. This footnote also confirms that this email message has been checked for the presence of computer viruses.

			VTS Incide	ent Rep	ort	
TYPE:	Incident	\boxtimes	Event 🗆	Defect		
AREA:	Reef VTS		Port VTS ⊠	Both		
NUMBER:	241 / 202 2	2				
Region:	Cairns 🛚		Townsville	Mackay 🗌	Gla	dstone 🗌 🕒 Brisbane 🗀
Reported By:	Name:			Date -	22/11/2	2022 Time - 1045h
Callers Contact No	0					
VHF Channel/s						
			VESSEL	DETAILS		
Ship Name		Bour	ity Hunter	IMO / Regis	stration	
Flag			,	Callsign	/	>
Next Port				DWT		
Vessel Type		Recreatuional Fishing Boat		Cargo		
LOA				Draft		
Incident Location (physical)		IVO	Tongue Reef off Port	Douglas.	7	
		Latitu	ıde 16° 13.037 'S	Longit		145° 57.669 'E
Date/Time incident 22			1.2022 / 1045h	Nº of persons Involved		1
Is anyone injured?			s / 🛛 No	(0)		
Is life threatened?	-	☐ Yes / ☒ No				
Is there any pollut	ion?	☐ Yes / ☐ No		/		
Pilot onboard?		∐ Ye	s / 🛛 No			
			INCIE	DENT		
General			Shipping Casualty		NAS Pro	vided
☐ SEARCH AND RE			GROUNDING		2 0	LOW WATER
MEDICAL EMERG	SENCY		COLLISION			ED CORRIDOR
POLLUTION			[] FIRE		CRITICAL TURN	
SECURITY INCIDENT		0	MECHANICAL FAILU		☐ EXITED DSA	
☐ PILOTAGE INCIDENT			NEAR MISS REPORT	TED	☐ OTHER	
		707	EVE	ENT		
_		Not	e: , Pollution, Security Incident, requires			
□ NAVIGATION HAZ)	UNIDENTIFIED VESS		∐ PLAC	E OF REFUGE
☑ OTHER – Recrea	ational Fis	sning	Vessel hit a Recreation	onal Diver		
			DEF	ECT		
☐ STEERING GEAR			☐ BRIDGE EQUIPMEN		☐ INADI	EQUATE MOORING
PROPELLER	·		☐ THRUSTERS BOW/S	STERN	□ NAVIGATION EQUIPMENT	



☐ COMMUNICATIONS EQUIPMENT

☐ LIFESAVING / FIRE- EQUIPMENT

☐ SUBSTANDARD CONDITIONS

☐ MASTER / CREW COMPETANCE/ COMMUNICATION

☐ PILOT LADDER

☐ PUMPING/COOLING SYSTEMS

☐ STABILITY

☐ ELECTRICAL/GENERATOR

☐ BRIDGE/ENGINE CONTROL

☐ CARGO DAMAGED/LEAKAGE

☐ MAIN ENGINE

		AID TO NAVIGA	ATION		
_		Coastal NavAids, email to Coas	stal.AtoN.Defects@tmr.qld.g		
LIGHT	□ BU	OY		RACON	
OTHER -					
DESC./CHARACTER -					
LOCATION (physical) -					
Latitude	° 'S	Longitude	0	Έ	
Report confirmed?	Yes	/ 🗌 No			
Details:					
		ILS (continued o			
Summary of Events: (Including weather conditions)	submerged recreational diver IVO Tongue Reef.				
	The Recreational di approximately 4 inc the injured person fi	hes in length, to l	nis upper arm.	The rescue h	
	The Vessel 'Bounty Douglas where QPS				
	NFA required by MS	SQ.			
Note: Events to be time stamped.		4			
	Double Click Here to	o Spell Check			
Actions taken:	$\Rightarrow \rightarrow$				
Contacted (Who)	5)	□ RHM □ AHM	⊠ MVTS ⊠ AM	☐ AMSA / RCC	QPS (Distress)
See relevant SOP for a	contact details				
		Other			
Other (e.g. POLREP is	ssued, Issues Alert)				
Safety Signal/Naviga	ation Broadcast:				
	Commenced:	Date- Click here	e to enter a da	te.	Time-


Date- Click here to enter a date.

Time-

Ceased:

Person completing report: Michael Buntingt		Date- 22/11/2022		Time-1045h	
Contact Details:	Phone	4052 7470	Email	vtscairns@msq.qld.gov.au	

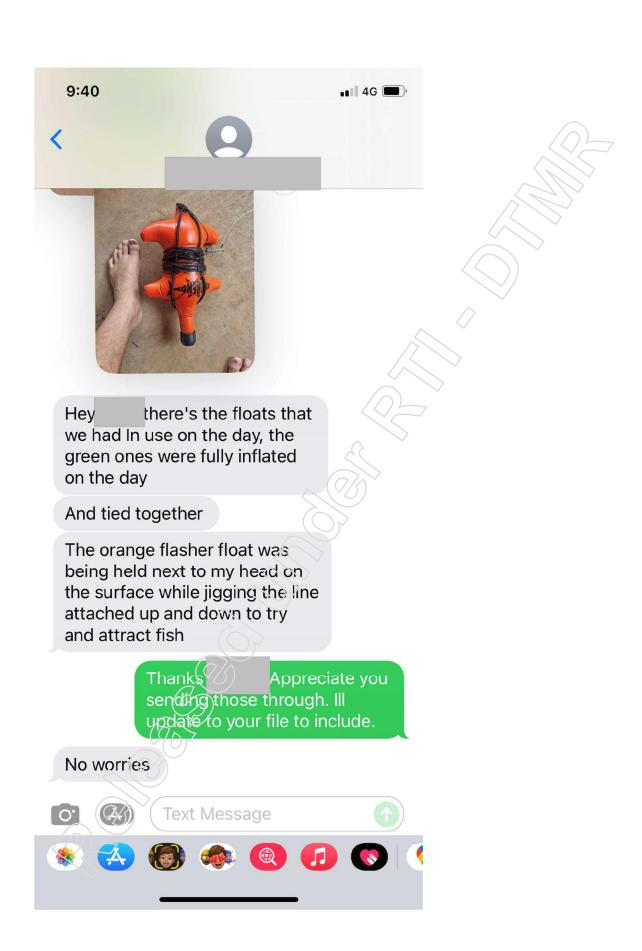




Text Message Mon, 30 Jan, 3:11 pm

You missed a call, but the caller didn't leave a message.







Our ref Your ref Enquiries 230/04036 MSC3636 Ellen Hatton

Department of Transport and Main Roads Maritime Safety Queensland

02nd February 2023

personal information

Dear personal information

I refer to the marine incident regarding a Domestic Commercial vessel and spear fisherman which you were involved on 22nd November 2022.

Maritime Safety Queensland (MSQ) is the government authority responsible for investigating marine safety incidents with recreational vessels. MSQ received advice regarding this Marine Incident from Australian Maritime Safety Authority (AMSA) to investigate the Recreational component of the incident.

I have carefully reviewed all the information, interviews and statements obtained by investigators relating to this incident and appreciate your assistance in the information you have provided.

As you were engaged in spear fishing and not diving operations Maritime Safety Queensland has identified that nil offence has been committed by the recreational vessel and therefore no further action will be taken by Maritime Safety Queensland in relation to this incident and findings will be passed onto AMSA to assist with their investigation.

An Alpha Flag (Diver Flag) is an internationally recognised Flag that is blue and white that is used to signal that a vessel has a diver down and other vessels should keep well clear and at slow speed. Although not required to be displayed by the recreational vessel due to the activity undertaken it could have alerted the other vessel of your location. Please note it is recommended that in future you ensure that you are thoroughly identifiable when undertaking spear fishing activities with an active lookout close by to monitor movement in the area. From investigations it is understood that you had 1 x small orange float attached to you to attract fish and another 2 x green floats in the vicinity.

If you have any questions at all, please contact Marine Officer Ellen Hatton on 07 4052 7400

Ellen Hatton
Marine Officer

 Telephone
 +61 7 4052 7400

 Facsimile
 +61 7 4052 7451

 Website
 www.tmr.qld.gov.au

 Email
 rhmcairns@msq.qld.gov.au

ABN 39 407 690 291



Marine Incident Investigation Report

Case Ref MSC3636-2023 Date 02/02/2023

To Area Manager Cairns

Copy to

Prepared by HATTON, Ellen C

Subject Bounty Hunter Contact with person

Category

1. PURPOSE OF INVESTIGATION

To investigate a marine incident and possible breaches of TOMSA, and provide advice and recommendations on safety and/or policy issues.

2. SUMMARY OF MARINE / POLLUTION INCIDENT

22/11/2022, 09:15 AM. Non Marine Incident. .

3. SHIPS INVOLVED

Ship 1 Name/Rego: BOUNTY HUNTER 10804QC

Ship 1 Type: Motor Boat

Ship 1 Engine Type:

Ship 1 Owner: Owner not recorded

Ship 2 Name/Rego: person

Ship 2 Type: Motor Boat

Ship 2 Engine Type: Outboard

Ship 2 Owner:

4. MASTER OF SHIP (if applicable)

Ship 1 Master:

Licence details: Licence details not recorded

Ship 2 Master: Licence details:

5. SUMMARY OF INVESTIGATION

This matter was reported to Maritime Safety Queensland (MSQ) Vessel traffic services department on 22nd December 2022 and an issues alert was sent and was tasked to the cairns region for investigation. As the Involved vessel was Domestic Commercial vessel MSQ passed the issues alert to Australian Maritime Safety Authority(AMSA) for investigation due to the jurisdiction. The marine incident involved a recreational spear fisherman being hit by a Domestic Commercial vessel resulting in significant injuries to the person in the water. AMSA conducted an investigation and concluded no offence had been committed and returned it to MSQ to ascertain possible breaches under the. Maritime Safety Queensland conducted investigations into the matter on the Recreational vessel.

6. FINDINGS (O/A)

As a result of investigations into this matter it was determined no offence was committed. The Person in the water was involved in spear fishing and is not deemed as diving therefore a dive flag is not required to be displayed under the Transport Operations Marine Safety Act.

7. CONCOUSION / RECOMMENDATION

As a result of findings into this investigation, it is recommended that no further action be taken against any individual or organisation in relation to this matter. A letter to the spearfisherman recommending the use of a means of alerting vessels to his presence when freediving in navigable waters

8. CASE REVIEWED

Reviewed by Area Manager: 02/02/2023 Reviewed by Compliance Unit: N/A Case Finalised: 02/02/2023

Printed from MSID: 9/02/2023 9:20:03 AM

MSID RTI Case Report (MSC3636)



Case - MSC3636 - Case Finalised - Closed AM - Bounty Hunter Contact with person

Case Reference	MSC3636-2023
DMS Container	230/04036
Subject of Case	Bounty Hunter Contact with person
Operation Name	bounty Hunter Contact with person
TOMSA	Yes
TOMPA	No
National	No
	5
Category Status	Case Finalised - Closed AM
Region (Lead)	Cairns
Investigator	HATTON, Ellen C
(Lead)	HATTON, Ellett C
Summary of Facts	This matter was reported to Maritime Safety Queensland (MSQ) Vessel traffic services department on 22nd December 2022 and an issues alert was sent and was tasked to the cairns region for investigation. As the Involved vessel was Domestic Commercial vessel MSQ passed the issues alert to Australian Maritime Safety Authority(AMSA) for investigation due to the jurisdiction. The marine incident involved a recreational spear fisherman being hit by a Domestic Commercial vessel resulting in significant injuries to the person in the water. AMSA conducted an investigation and concluded no offence had been committed and returned it to MSQ to ascertain possible breaches under the. Maritime Safety Queensland conducted investigations into the matter on the Recreational vessel.
MSO Attended	No
MSQ Attended MSQ Officer/s	INU
MSQ Contact No.	
QPS Attended	No
QPS Officer/s	NO .
QPS Contact No.	
QAS Attended	No
QAS Officer/s	NO
QAS Contact No.	
QBFP Attended	No
QBFP Officer/s	100
QBFP Contact No.	
Other Agencies	No
Other Agency	NO N
Officers	
Other Agency	
Contact/s	
Case Assigned	19/01/2023
Case Accepted	19/01/2023
Expected Days to	182
Complete	$(\mathcal{C}_{\mathcal{O}})$
Completion Due	20/07/2023
Date	
Case Complete	2/02/2023
Case Checked	2/02/2023
(AM)	
Case Closed -	
Prosecution	
Case Closed -	
Admin Action	
Case Closed -	
AMSA	
Case Closed -	
Coroner	
Case Closed (CU)	2 (22 (222
Case Closed -	2/02/2023
Finalised (AM)	

Case Closed - Finalised (CU)	
Review Action	No
Required	
Review Action	No
Completed	
Conclusion	As a result of findings into this investigation, it is recommended that no further action be taken
	against any individual or organisation in relation to this matter. A letter to the spearfisherman
	recommending the use of a means of alerting vessels to his presence when freediving in
	navigable waters
Finalised - NFA	No
Finalised -	Yes
Education	
Finalised - Formal	No
Warning	
Finalised -	No
Infringement	v \
Finalised -	No
Prosecution	
Finalised -	No
Administrative	
Total Hour of	3.2
Effort	
Notes	
Refer for CU	No
Action	
Findings	As a result of investigations into this matter it was determined no offence was committed The
5595	Person in the water was involved in spear fishing and is not deemed as diving therefore a dive
	flag is not required to be displayed under the Transport Operations Marine Safety Act.

Role	Witnessing Ship
	(VZ)
Ship Unit	02
Ship Damage/Loss	
Ship Registration Type	Recreational
Details	
Notes	, i
Ship Type	Motor Boat
Ship Name	
Ship Registration	personal
Former Names	
Previous Registration	
Make/Model	6.4M FORMULA F21 OPEN/DINGHY/RUNABOUT FIBREGLASS (G
Length (m)	6.4
Beam (m)	2.4
Year Built	2007
Hull Material	Fibreglass/GRP
Primary Colour	White
Power Description	250hp
Number of Engines	1
Engine Type	Outboard
Total Kilowatt Power	186.5
Total Horse Power	250
Identification Number (HIN/SIN)	AUFPB01521H707
Notes	

Role	Involved Ship
Ship Unit	01
Ship Damage/Loss	
Ship Registration Type	
Details	
Notes	

Ship Type	Motor Boat
Ship Name	BOUNTY HUNTER
Ship Registration	10804QC
Former Names	
Previous Registration	
Make/Model	
Length (m)	
Beam (m)	
Year Built	
Hull Material	
Primary Colour	
Power Description	
Number of Engines	
Engine Type	
Total Kilowatt Power	
Total Horse Power	
Identification Number (HIN/SIN)	
Notes	



Role	
Ship Unit	/2
Injury Status	
Details	l
Notes	(0)_
Customer Reference No.	
Family Name	
First Name	
Middle Names	
Gender	
Date of Birth	
Place of Birth	N'R
Nationality	
ATSI	
Also Known As	
ABN	
Photograph	
Full Name	
Email	
Business Phone	
Mobile Phone	
Other Phone	
Home Phone	
Notes	



Role	
Ship Unit	
Injury Status	
Details	
Notes	
Customer Reference No.	
Family Name	
First Name	NR
Middle Names	
Gender	
Date of Birth	
Place of Birth	
Nationality	
ATSI	
Also Known As	
ABN	
Photograph	

Full Name		
Email		
Business Phone		
Mobile Phone	NR	
Other Phone		
Home Phone		
Notes		
		ii k
Role		
Ship Unit		
Injury Status		
Details		
Notes		
Customer Reference No.		
Family Name		
First Name		
Middle Names		
Gender		
Date of Birth		
Place of Birth	NR	
Nationality		
ATSI		
Also Known As		
ABN		
Photograph		
Full Name		
Email		
Business Phone		
Mobile Phone		
Other Phone		<
Home Phone		
Notes	_ (1

Role	Other
Ship Unit	02
Injury Status	Serious Injury
Details	Involved in Speer fishing
Notes	
Customer Reference No.	
Family Name	personal info
First Name	
Middle Names	
Gender	
Date of Birth	
Place of Birth	
Nationality	
ATSI	
Also Known As	
ABN	
Photograph	
Fuii Name	
Email	
Business Phone	
Mobile Phone	personal in
Other Phone	
Home Phone	
Notes	

\bigcirc	Notes	

Туре	Data Entry
Task Title	Data Entry
Status	Task Complete
Task / Entry Date	19/01/2023
Task / Entry Time	13:00
Assigned / Recorder	HATTON, Ellen C
Region	Cairns
Hours of Effort	2
Due Date	
Days to Due Date	
Status Indices	1
Task Description (Running Sheet)	Data entry
Completed Date	19/01/2022
Notes	

Notes	
Туре	Enquiry
Task Title	Contact WH&S
Status	Task Complete
Task / Entry Date	19/01/2023
Task / Entry Time	10:27
Assigned / Recorder	DOWNES, John M
Region	Cairns
Hours of Effort	0.2
Due Date	
Days to Due Date	
Status Indices	1
Task Description	Contact NR to seek advice on definition of a
(Running Sheet)	diver - Confirmed that Diver does not include snorkeler or spear fisherman.
Completed Date	19/01/2023
Notes	Δ'(

Notes	(7)
Туре	Running Sheet Entry
Task Title	Attempt to call injured for version of events - nil answer
Status	Task Complete
Task / Entry Date	30/01/2023
Task / Entry Time	12:21
Assigned / Recorder	HATTON, Ellen C
Region	Cairns
Hours of Effort	
Due Date	
Days to Due Date	
Status Indices	1
Task Description (Running Sheet)	Attempt to call personal information Nil answer
Completed Date	30/01/2023
Notes	

Notes	
Type	Enquiry
Task Title	Contact injured personal inf
Status	Task Complete
Task / Entry	30/01/2023
Date	
Task / Entry	15:19
Time	
Assigned /	HATTON, Ellen C
Recorder	
Region	Cairns
Hours of Effort	1
Due Date	
Days to Due	
Date	

Status Indices	1
Task	tried to call person 30/01/2023 at 12:21 - returned called missed at 3:11pm called
Description	him back at 3.19 and had a 20 minute conversation and got his version of events.
(Running	Confirmed was engaged in Spear fishing - no tanks - Not diving therefore not require
Sheet)	to display dive flag. Sent 2 x photos through on 01/02/2023 of floats that he was using
	- Green floats x 2 were inflated on the day and tied together. The orange floa was held
	next to his head on the surface while jigging the line attached up and down to try and
	attract fish.
Completed	1/02/2023
Date	
Notes	

Туре	Case Trigger
Details	
Notes	
Marine Incident No.	MSQ25525-2022
Incident Type	Marine Incident
Date	22/11/2022
Time	09:15:00:ttt
Caseman ID	
Incident Report Details	
Water Type	Beyond Partially Smooth
Coordinates	Beyeria Faraniy Sillooti
Latitude	-16.2219166667
Longitude	145.9674333333
Location Name	143.9074333333
Region	Cairns
Weather Conditions	Cloudy
Visibility Conditions	Good
Water Conditions	Choppy
Swell Height (m)	M 1 (7 45 l)
Wind Speed	Moderate (7 - 15 kts)
Wind Direction	South East
Type of Marine Incident	Non Marine Incident
Incident Consequence	Grievous bodily harm (Hospital admission
Public Interest	Likelihood of civil litigation
Highest Ship Class	Recreational
Compliance Weighting	0
Weighting Reason	
Original Rating Score	14
Final Rating Score	14
Category	5
Fatalities (No.)	0
Injuries - Serious (No.)	1
Injuries - Minor (No.)	0
Minor Damage (Ships)	0
Moderate Damage (Ships)	0
Major Darnage (Ships)	0
Lost Ships	0
Pollution Category	
Pollution Source	
Pollutant	
Pollution - Extent (Length)	
Pollution - Extent (Width)	
Pollution - Extent (Area)	
Pollution - Extent (Volume)	
Pollution - Discharge Been Stopped?	No
Pollution - Photos Taken	No
Pollution - Video Taken	No
Pollution - Samples Taken	No
Pollutions - Samples Taken By	
Pollution - Statutory Authority	MSQ

Pollution - Combat Authority	MSQ
Pollution - Response Brief	
Notes	
(H-N1) Failure to comply with ColRegs	No
(H-N2) Insufficient voyage planning	No
(H-N3) Excessive Speed	No
(H-N4) Navigation Error - Other	No
(H-P5) Inadequate training	No
	No
(H-P6) Inappropriate instructions to crew (H-P7) Communications Failure	No No
<u>, , , , , , , , , , , , , , , , , , , </u>	
(H-P8) SMS Failure	No
(H-O9) Inattention	No
(H-O10) Inexperience/lack of knowledge	No
(H-O11) Bridge Watch keeping failure	No
(H-O12) Insufficient crew numbers	No
(H-O13) Mooring Failure	No
(H-O14) Insufficient maintenance	No
(H-O15) Overloading	No
(H-O16) Operational error - other	No
(M-V1) Bridge or Navigation Failure	No
(M-V2) Electrical system failure	No
(M-V4) Propulsion system failure	No </td
(M-V5) Hull Breach	No
(M-V6) Equipment failure - other	No
(M-V7) Fuel or gas leak	No
(M-DC8) Inadequate stability - shifting cargo	No
(M-D9) Inappropriate hull/equipment - Construction	No
(M-DC10) Inappropriate hull/equipment - design	No /
(M-DC11) Vessel construction failure - other	No
(M-SS12) Shore structure design	No
(M-SS13) Shore structure maintenance	No
(M-SS14) Gangway/Boarding Ladders	No
(E-H15) Floating or Submerged object	No
(E-H17) Hazardous waters - uncharted hazards	No
(E-H16) Wash of passing vessel	No
(E-H18) Hazard - other	No
(CF1) Insufficient safety equipment	No
(CF2) Tidal conditions	No
(CF3) Bar conditions	No
(CF4) Hazardous season (cyclones etc)	No
(CF5) Hazardous waters - obstructions	No
(CF6) Poor Visability	No
(CF7) Sea state	No
(CF8) Wind	No
(CF9) Heavy traffic area	No
(CF10) Medical condition	No
(CF-10) Medical condition (CF-11) Alcohol / Drugs	No
(CF12) Fatigue	No No
(CF13) Failure to wear lifejackets	No
(CF14) Failure to wear engine kill lanyard	No
MR-T Value	0
MR-C Value	10
MR-PI Value	4
Days Since (Incident)	140.6



Role	Subject Of
Details	
Notes	
Document Type	Marine Incident Report
Document Title	Incident Report - AMSA Form 19
DMS Item No.	102939-MOC
Other Reference	

Publish Date	25/11/2022
Details	
Embedded (Picture)	
Hyperlink	
Document Text	
Source Reliability	Not Evaluated
Information Truth	Not Evaluated
Notes	

\bigcirc	Role	Subject Of
	Details	
	Notes	
	Document Type	Other
	Document Title	Closure letter
	DMS Item No.	E103032-MOC
	Other Reference	
	Publish Date	2/02/2023
	Details	
	Embedded (Picture)	
	Hyperlink	
	Document Text	
	Source Reliability	Not Evaluated
	Information Truth	Not Evaluated
	Notes	