Drafting and Design Presentation Standards Manual Volume 1: Chapter 2 – General Standards Appendix 2D TMR Drawing Sheets

January 2022



Copyright

© The State of Queensland (Department of Transport and Main Roads) 2022.

Licence



This work is licensed by the State of Queensland (Department of Transport and Main Roads) under a Creative Commons Attribution (CC BY) 4.0 International licence.

CC BY licence summary statement

In essence, you are free to copy, communicate and adapt this work, as long as you attribute the work to the State of Queensland (Department of Transport and Main Roads). To view a copy of this licence, visit: <u>https://creativecommons.org/licenses/by/4.0/</u>

Translating and interpreting assistance



The Queensland Government is committed to providing accessible services to Queenslanders from all cultural and linguistic backgrounds. If you have difficulty understanding this publication and need a translator, please call the Translating and Interpreting Service (TIS National) on 13 14 50 and ask them to telephone the Queensland Department of Transport and Main Roads on 13 74 68.

Disclaimer

While every care has been taken in preparing this publication, the State of Queensland accepts no responsibility for decisions or actions taken as a result of any data, information, statement or advice, expressed or implied, contained within. To the best of our knowledge, the content was correct at the time of publishing.

Feedback

Please send your feedback regarding this document to: tmr.techdocs@tmr.qld.gov.au

Amendment Register


lssue / Rev no.	Reference section	Description of revision	Authorised by	Date
1	Chapter 2 Appendix 2D	Contents updated to reflect current departmental policies, standards and requirements:	Owen Arndt	February 2014
		 Standard title blocks 		
		 Update to corporate template 		
2	Chapter 2 Appendix 2D	Added headings & table of contents	Director (Road Design) Geospatial, Design and	October 2016
	Chapter 2 Appendix 2D	Added introductory paragraph	Capability (E&T)	
	Standard Drawing Sheets	Removal of unnecessary default text attributes from title blocks and rearrange drawing sheets		
3	Chapter 2 Appendix 2D	 Update to all standard title blocks Bridge Design Details sheet replaced with new Structural Design Details sheet New Geotechnical sheet for geotechnical investigations 	Director (Road Design) Geospatial, Design and Capability (E&T)	August 2019
4	Chapter 2 Appendix 2D	 Update to road design civil works standard drawing sheet due to new electronic signature requirements. 	Director (Road Design) (E&T)	March 2021
5	Chapter 2 Appendix 2D	 Update to MRB_Detail, MRT_Detail, MRG_Detail and MRG_Invest drawing sheets 	Director (Road Design) (E&T)	January 2022


Contents

TMR Standard drawing sheet – Road design details and civil works	. 1
TMR Standard drawing sheet – Structural design details	. 2
TMR Standard drawing sheet – Traffic signal details	. 3
TMR Standard drawing sheet – Geotechnical design details	. 4
TMR Standard drawing sheet – Geotechnical investigation location	. 5
TMR Standard drawing sheet – Resumptions	. 6
TMR Standard drawing sheet – Native Title	. 7
TMR Standard drawing sheet – Limited Access	. 8


For appropriate usage of all TMR Standard Drawing Sheets please refer to Chapter 2. Table 2.4.3.1 and Chapter 1, Figure 1.6.3.1, Volume 1 of the *Drafting and Design Presentation Standards Manual*.

TMR Standard drawing sheet – Road design details and civil works







TMR Standard drawing sheet – Structural design details



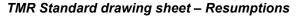
TMR Standard drawing sheet – Traffic signal details




TMR Standard drawing sheet – Geotechnical design details




TMR Standard drawing sheet – Geotechnical investigation location





TMR Standard drawing sheet – Native Title



TMR Standard drawing sheet – Limited Access

MRR_LIMITED ACCESS LIMITED ACCESS	ING No. of digenteenseland	τομ Eug supp	Department of Transport and Main Roofe
Protecty Description/s Level of Access More Water	Drawn Examined MillED ACCESS DRAWING	$\sum_{i=1}^{i}$	
Protecty Description/s Level of Access More Water	Comments (Permit Tile Reference, Subsequent DMR opproved VIE Access Usage: Local/State Covernment Land Use opprovals	-IMITED ACCES ITED ACCESS	
Property.	Mox. Width Actual Land Use Occuring ISS	MRR_ LIM	
γ) [pi] mioλ	Access Property Description/s		