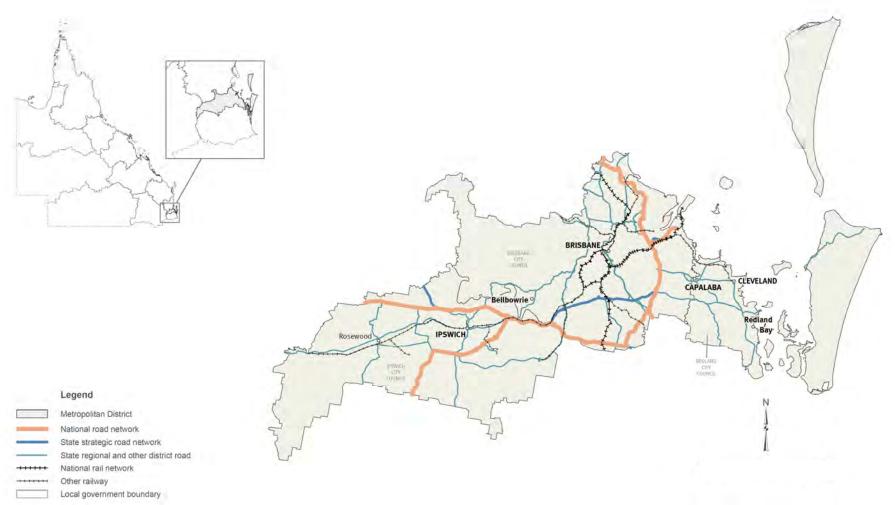




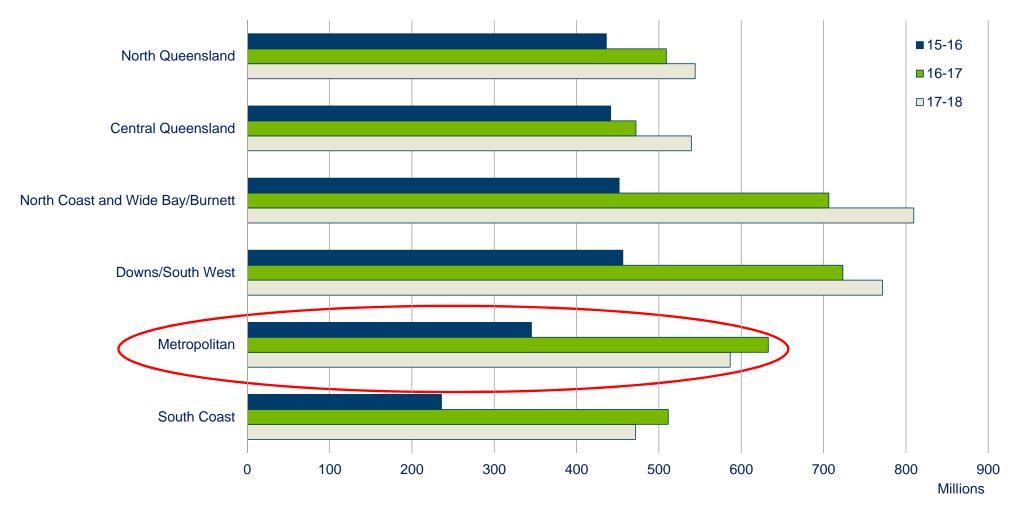


# **Metropolitan Region**





## Transport and Main Roads regional program values



# Our program

QTRIP funding allocations	2016-17	Four year total
Metropolitan District	\$ 633m	\$ 2,451m



### Our program

#### Significant projects:

- Gateway Upgrade North
- Rocklea to Darra

#### **Construction projects:**

- Mount Crosby Road Delacy Street / Pine Street
- North Brisbane Cycleway Somerset Street / Rigby Street
- Safety Works various projects.

**Gateway Upgrade North** 



#### **Budget and scope**

Contract value = \$632 million 80:20 joint funding by Australian and Queensland governments.

# **Gateway Upgrade North**

#### Risks and delivery mechanism

10|

Key Risks	Delivery mechanism	
Stakeholder Management	Early Contractor Involvement Procurement Process	
Traffic management	Roads and Maritime Services Deed, Design and	
Public utility plant (PUP) relocations	Construct	
Design and Construction management	Pre-qualification level	
	F150PLUS, R5, B4	
	BD3, ES1, GE3, HE3, HD3, TE3	

Timetable	Date
Contract award	Q2 2015
Start of construction	Q1 2016
Complete construction	Q4 2018

# Rocklea to Darra, Ipswich Motorway Upgrade (Stage 1 Package 1)

#### **Budget and scope**

Estimated Contract Value = \$180 million

50:50 joint funding by Australian and Queensland governments.



Stage 1: Granard Road (Rocklea) to Oxley Road (Oxley)

# Rocklea to Darra, Ipswich Motorway Upgrade (Stage 1 Package 1)

#### Risk and delivery mechanism

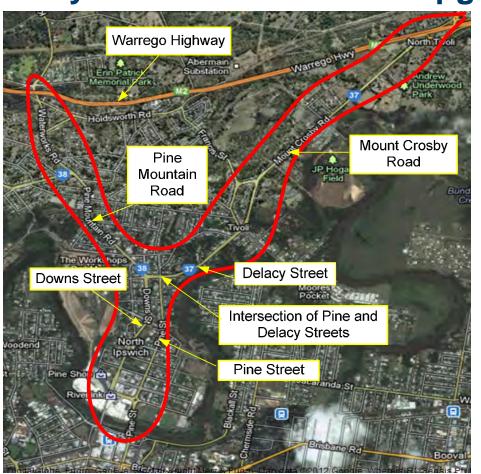
Key Risks	Delivery mechanism
Land acquisitions	Early Contractor Involvement Procurement Process
Traffic management	Collaborative Project Agreement Contract, Design
Public utility plant (PUP) relocations	and Construct
Design and Construction management	Pre-qualification level
	R5/B4/F-open
	BD3, HE3, HD3, TE3, GE3

Timetable	Date
Request for proposals	20 May 2016
Contract award	Q1 2017
Complete construction	2019

# **Construction Project**Mount Crosby Road – Pine and Delacy Streets Intersection Upgrade

#### **Budget and scope**

Estimated Contract Value = \$2 million.



# **Mount Crosby Road – Pine and Delacy Streets Intersection Upgrade**

#### Risk and delivery mechanism

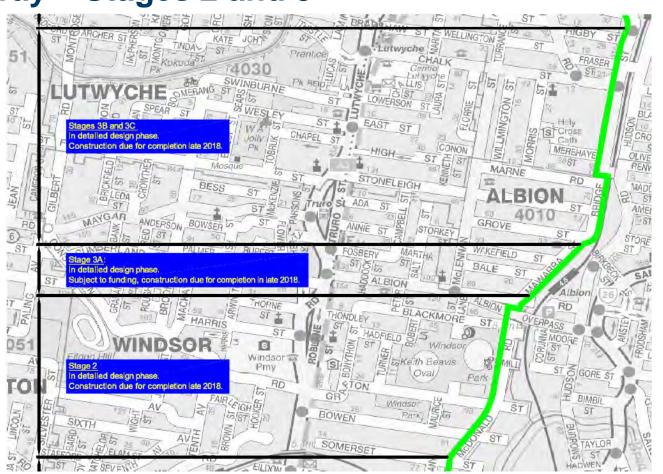
Key Risks	Delivery mechanism
Stakeholder Management	TIC-CO
Constrained Environment	Pre-qualification level
	R3, F2

Timetable	Date
Invitation to Tender	Q3 2016
Letter of Acceptance	Q4 2016
Complete construction	Q2 2017

# **Construction Project**North Brisbane Cycleway – Stages 2 and 3

#### **Budget and scope**

Estimated Contract Value = \$6.1 million.



## North Brisbane Cycleway – Stages 2 and 3

#### Risk and delivery mechanism

Key Risks	Delivery mechanism	
Stakeholder Management	TIC	
Traffic Management	Pre-qualification level	
O .	Pre-qualification level	

Timetable	Date
Invitation to Tender	Q1 2017
Letter of Acceptance	Q2 2017
Complete construction	Q3 2018

# **Construction Projects**Safety Works – various projects

#### **Budget and scope**

Projects Total Estimated Contract Value = \$8.3 million

#### **Typical Construction Projects – Safety Program**

- Redland Sub-Arterial Road (Moxon Road Tingalpa Creek Bridge) (\$1.1 million)
- Rosewood Warrill View Road; Cobb Lane (\$1.8 million).

## Safety Works (all projects)

#### Risk and delivery mechanism

Key Risks	Delivery mechanism
Public Utility Services	TIC-CO
Traffic Management	Pre-qualification level
Stakeholder Management	R2, F2
	R2, F5 (Rosewood – Warrill View Road)

Timetable	Date
Invitation to Tender	From Q3 2016
Letter of Acceptance	From Q4 2016
Complete construction	From Q2 2017

# Thank you



# Agenda

Our region

Our program

**Significant projects** 

Planning and design projects

**Construction projects** 

### Our region

North Coast and Wide Bay / Burnett Region

**Doug Wass** 

**Regional Director** 

Stephen Mallows

**District Director** 

**North Coast District** 

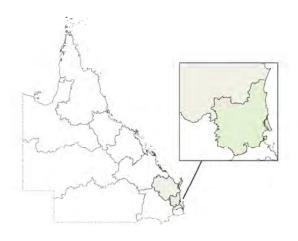
Adam Williams


**District Director** 

**Wide Bay/Burnett District** 



## North Coast Wide Bay/Burnett Region





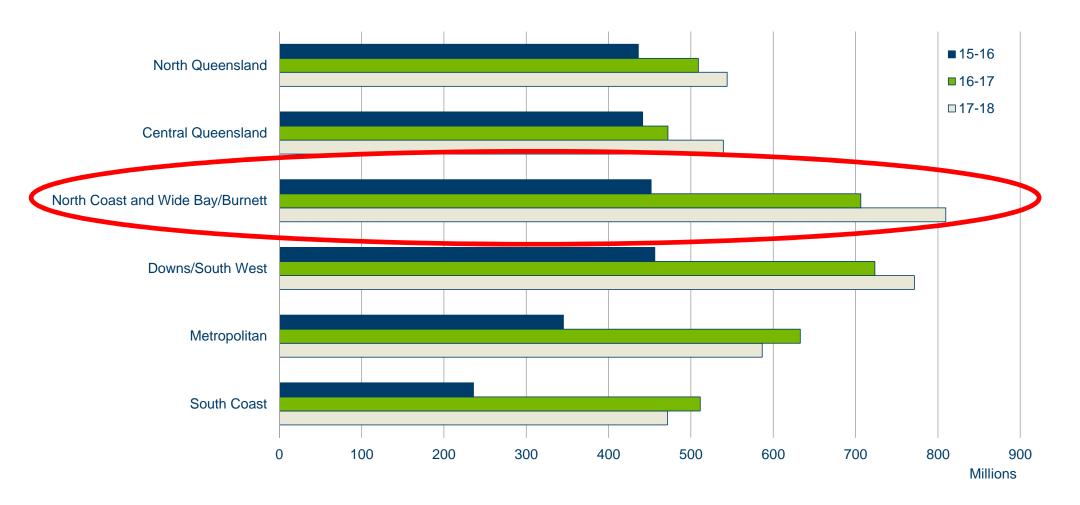


# Our program

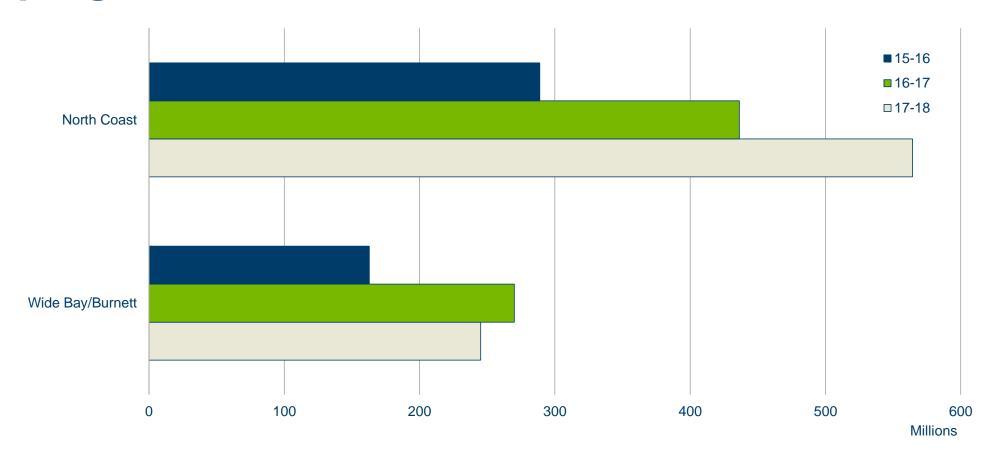
QTRIP funding allocations	2016-17	Four year total
North Coast District	\$ 436m	\$ 2,020m
Wide Bay/Burnett District	\$ 270m	\$ 890m



## Transport and Main Roads regional program values



# North Coast and Wide Bay/Burnett regional program values



Significant projects – North Coast District

- Caloundra to Sunshine Motorway Project (Bruce Highway)
- Caboolture Bribie Island Road to Caloundra Road Safety Barriers (Bruce Highway).



# Caloundra to Sunshine Motorway Project (Bruce Highway)

- Project Number 280/10A/1
- Tenders closed March 2016
- Tender Assessment is being finalised and the winning tenderer will be publically announced.

Construction work expected to start in Q4 2016 and continue until 2020

# Caboolture – Bribie Island Road to Caloundra Road Safety Barriers (Bruce Highway)

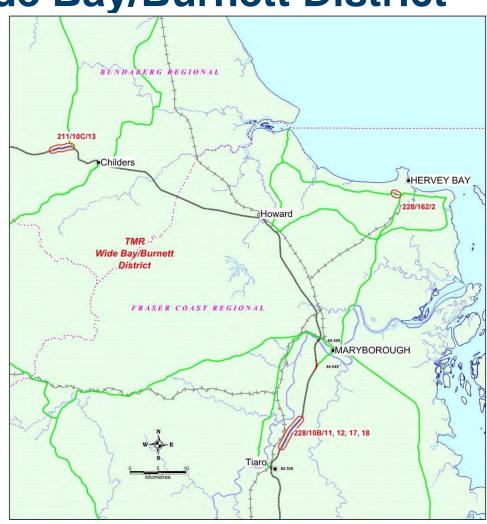
- Project Numbers D07/10A/403, 404 and 405
- Installation of safety barriers in three contracts
- Procurement method is open tender.

# Caboolture – Bribie Island Road to Caloundra Road Safety Barriers (Bruce Highway)

Project Number	Location	Approximate quarter to be called	Estimated contract value
D07/10A/404	Caboolture – Bribie Island Road to Pumicestone Road	Q3 2016	\$6.3m
	Pumicestone Road to Tibrogargan Creek	Q4 2016	\$11.2m
D07/10A/403 D07/10A/405	Tibrogargan Creek to Caloundra Road	Q1 2017	\$30m

Significant projects – Wide Bay/Burnett District

- Bruce Highway, north of Tiaro, widening, overlay and overtaking lanes
- Pialba Burrum Heads Road (Hervey Bay), reconfigure intersection
- Bruce Highway, north of Childers, rehabilitate and widen.



### **Bruce Highway, north of Tiaro**

- Project numbers 228/10B/11, 12, 17 and 18
- Two overtaking lanes plus widen and overlay on two other sites
- Estimated contract value \$12.5 million
- Invitation to tender Q4 2016.

**Estimated construction completion – March 2018** 

### Pialba to Burrum Heads Road (Hervey Bay)

- Project Number 228/162/2
- Reconfigure the intersections of Scrub Hill Road and Wide Bay Drive with the Pialba – Burrum Heads Road.
- Estimated contract value \$12 million
- Invitation to tender Q1 2017.



#### Estimated construction completion – August 2018

### **Bruce Highway, north of Childers**

- Project Number 211/10C/13
- Rehabilitate and widen, north of Childers
- Estimated contract value \$10 million
- Invitation to tender Q2 2017.

Estimated construction completion – March 2018

## Our projects – planning and design

#### **North Coast District**

Project Name	Work Type	Procurement Method	Approx quarter to be called	Est contract budget (\$'000)
Sunshine Motorway – Managed Motorways	Planning – Options Analysis and Business Case	Sole Invitation	Q1 2017	40
Yandina – Bli Bli Road	Planning – Route Study	Restricted Tender	Q4 2016	120
Eumundi Kenilworth Road	Planning – Route Study	Restricted Tender	Q1 2017	180
Beckmans Road Upgrade	Planning – Business Case	Restricted tender	Q4 2016	200

## Our projects – planning and design

#### **Wide Bay/Burnett District**

Project Name	Work Type	Procurement Method	Approx quarter to be called	Est contract budget (\$'000)
Chinchilla – Wondai Road, timber bridge replacement	Planning – Options Analysis and Business Case to replace a timber bridge	Restricted Tender	Q2 2017	40
Mundubbera – Durong Road, shoulder sealing	Planning – Options Analysis and Business Case	Restricted Tender	Q2 2017	40
Active Transport on Normanby Bridge, Gympie	Planning – Options Analysis and Business Case	Restricted Tender	Q2 2017	40

# Our projects – planning and design

#### **Wide Bay/Burnett District**

Project Name	Work Type	Procurement Method	Approx quarter to be called	Est contract budget (\$'000)
Active Transport over Washpool Creek culvert on Goodwood Road in Bundaberg	Planning – Options Analysis and Business Case	Sole Invitation	Q1 2017	70
Bruce Highway – priority flood immunity	Planning – Options Analysis and Business Case	Restricted Tender	Q4 2016	120

# Our projects – construction

#### **North Coast District**

Project	Name	Work Type	Procurement Method	Approx quarter to be called	Est contract budget
280/138/1	Yandina-Coolum Road	Widen pavement	Open Tender	Q3 2016	\$2.8m
250/121/401	Park / Lipscombe Roads	Intersection improvement	Open Tender	Q3 2016	\$1.6m
250/120/404	Anzac Avenue	Widening for cycle lanes	Open Tender	Q3 2016	\$5.0m
	Deception Bay Road	Asphalt rehabilitation	Open Tender	Q3 2016	\$2.3m

# Our projects – construction

#### **Wide Bay/Burnett District**

Project	Name	Work Type	Procurement Method	Approx quarter to be called	Est contract budget
211/10D/6	Bruce Highway	Widen and overlay	Open Tender	Q2 2017	\$3.8m
	North Burnett	Asphalt resurfacing	Open Tender	Q1 2017	\$4m
D12/D001/717	South Burnett	Reseal, bitumen chip	Open Tender	Q3 2016	\$3m
	Various locations	Reseal, bitumen chip	Open Tender	Q3 2016	\$1.6m

# Thank you



# Agenda **Our region Our program Significant projects Construction projects** South Coast Region QTRIP Industry Briefing | 2 August 2016 42 |

# **Our region**



# **Our region South Coast Region**

Paul Noonan

Regional Director

Alan Stone

District Director

(South Coast)




# Our region

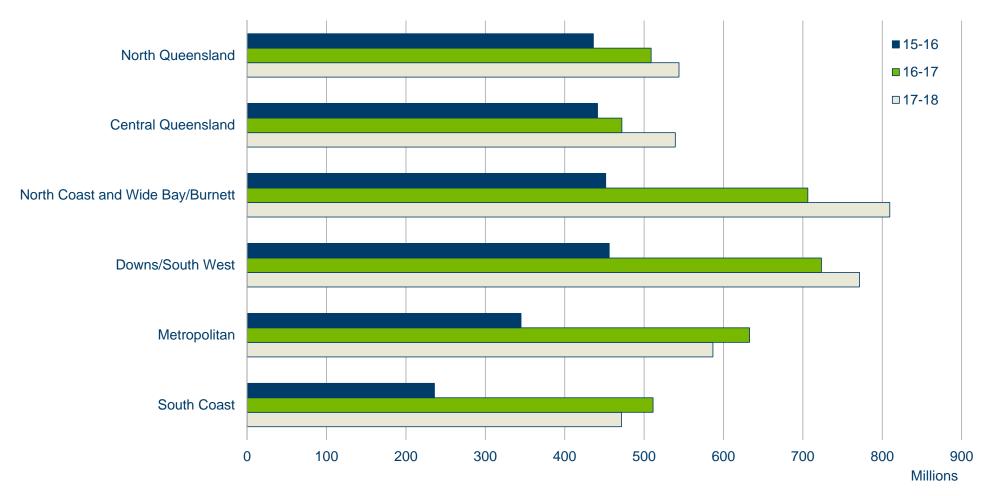
Local government boundary

### Our opportunities and challenges

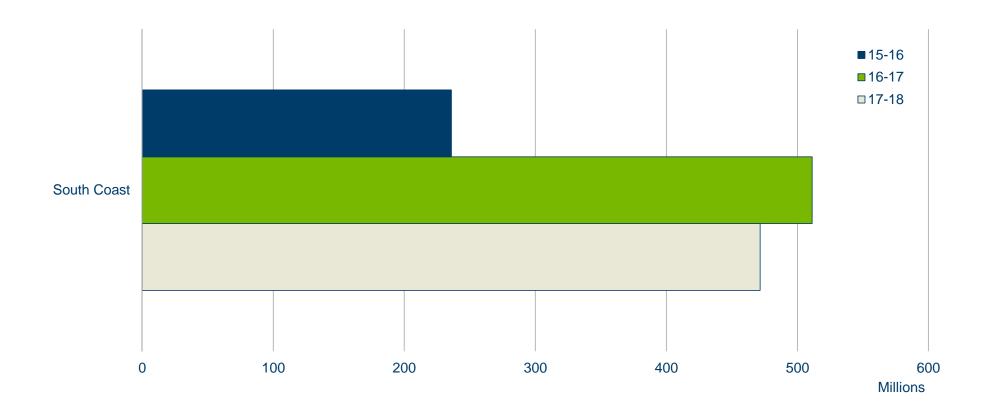




# Transport and Main Roads regional program values



# South Coast regional program values



# Our program

QTRIP funding allocations	2016-17	Four year total
South Coast District	\$ 511m	\$ 1,197m



### Our program

#### Significant projects

- Waterford –Tamborine Road
- Nerang Broadbeach Road
- M1/M3 Merge Upgrade
- M1 Upgrade Mudgeeraba to Varsity Lakes.

#### Waterford-Tamborine Road

#### Risks and delivery mechanism

Risks	
-------	--

Public utility plant (PUP) relocations adjacent to development site interaction

#### **Delivery mechanism**

TIC-CO

#### **Pre-qualification level**

R4, F20

Timetable	Date
Invitation to Tender	Q1 2017
Letter of Acceptance	Q2 2017
Complete construction	Q3 2018

### 240/207/5: Waterford – Tamborine Road

Sections: 11.34 – 13.40km (Anzac Avenue – Hotz Road)

#### **Budget and scope**

The **\$26** million project will:

- Upgrade the intersections of Waterford—Tamborine Road and;
  - Anzac Avenue
  - Stockleigh Road
  - Pioneer Drive, and
  - Hotz Road
- Duplicate the existing 2.6 kilometre stretch between Anzac Avenue and Hotz Road from one to two lanes in each direction
- Install a centre median to separate northbound and southbound traffic lanes
- Signalised emergency access for Fire and State Emergency Services.

#### Tender to be called – Q4 2016

## Waterford-Tamborine Road project location

 The Waterford—Tamborine Road Intersection Upgrade spans from Anzac Avenue (Logan Village) to Hotz Road (Yarrabilba).



# Nerang-Broadbeach Road

#### Risks and delivery mechanism

Risks
High-volume traffic environment
Stakeholder management

<b>Delivery mechanism</b>	
TIC-CO	

Pre-qualification level
R3 or R4

Timetable	Date
Invitation to Tender	Q4 2016
Letter of Acceptance	Q1 2017
Complete construction	Q4 2017

## Nerang-Broadbeach Road

#### **Budget and scope**

The **\$5.5** million roundabout upgrade will include:

- an additional lane from Gooding Drive east through to Gooding Drive west
- a slip lane for northbound traffic turning from Gooding Drive west onto Nerang
   Broadbeach Road
- increasing pedestrian and cyclist connections
- modifying and extending the existing footpaths located on the southeast corner of the roundabout
- installation of signage and line marking to inform early lane selection
- Installation of signals at the intersection of Palm Meadows and Gooding drives.

#### Tender to be called – Q4 2016

# Nerang-Broadbeach Road project location

 The Gooding Drive roundabout connects Nerang–Broadbeach Road, Gooding Drive and the Robina Parkway at Merrimac.



# M1/M3 Merge Upgrade

#### Risks and delivery mechanism

Risks
Constrained environment
Compressed delivery timeframe
High traffic volume environment

Delivery mechanism	
ECI	

Pre-qualification level	
R5, F100, B4	

Timetable	Date
Invitation to Tender	TBA
Letter of Acceptance	TBA
Complete construction	TBA

# M1/M3 Merge Upgrade

(Federal Government funding to be confirmed)

#### **Budget and scope**

The **\$210** million upgrade will include:

- Improvements to three kilometres of the M1 between Eight Mile Plains and Springwood
- Increasing through travel lanes from three to five lanes in the southbound direction
- Relocation of the southbound bus only on-ramp to the M1 at Eight Mile Plains to the Underwood Road overpass
- Construction of a new four lane Underwood Road bridge overpass
- Managed motorways components.

**Queensland Government committed 20% funding Australian Government committed 50% funding** 

## M1/M3 Merge Upgrade project location

- Pacific Motorway (M1) Eight Mile Plains to Springwood (Southbound)
- Project scope is highlighted in green.



# M1 Upgrade – Mudgeeraba to Varsity

#### Risks and delivery mechanism

Risks	Delivery mechanism
Constrained environment	TIC-CO
Compressed delivery timeframe	Pre-qualification level
High traffic volume environment	R5, F100, B4

Timetable	Date
Invitation to Tender	TBA
Letter of Acceptance	TBA
Complete construction	TBA

# M1 Upgrade – Mudgeeraba to Varsity

(Federal Government funding to be confirmed)

#### **Budget and scope**

- The \$220 million upgrade will include:
  - Widening the north and southbound lanes from four to six lanes between Mudgeeraba (Exit 79) and Varsity Lakes (Exit 85) interchanges.

**Queensland Government committed 20% funding Australian Government committed 50% funding** 

# M1 Upgrade – Mudgeeraba to Varsity project location

Pacific Motorway (M1) – Mudgeeraba (Exit 79) to Varsity (Exit 85)



# Our projects Construction projects

#### **Cunningham Highway**

207/17B/800

Pavement rehabilitation

Ipswich – Warwick between Mutdapilly

and Warrill View

Contract value: \$10 million

Tender timing: Q3 2016

#### Pacific Motorway (M1)

D10/12A/400

Barrier installation

Sections: 0-79.00km

Contract value: \$9.5 million

Tender timing: Q3 2016

# **Our projects Cycleway Construction Projects**

#### **Lake Intrepid Cycleway**

230/C020/1

Southport–Burleigh Road, Mermaid Waters

**Sections:** 8.30–9.25km

Contract value: \$3.1 million

Tender timing: Q4 2016

# Scrubby Creek Cycle and Pedestrian Bridge

240/C004/1

Brisbane–Beenleigh Road, Waterford West

**Sections:** 8.20–8.47km

Contract value: \$2.5 million

Tender timing: Q4 2016

# Thank you







## Our region

#### **Downs South West Region**

Kym Murphy **Regional Director** 

Dereck Sanderson

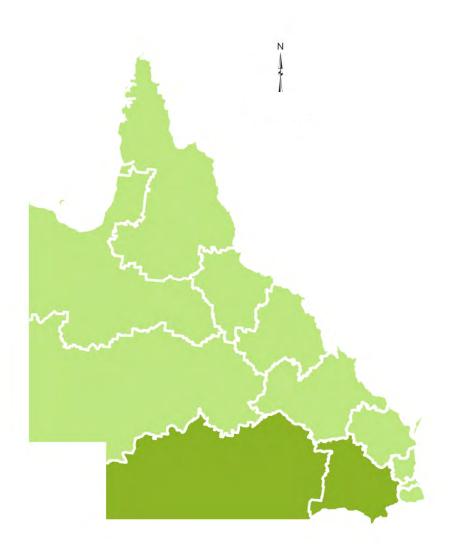
District Director

(Darling Downs)

Chris Lunson

District Director

(South West)



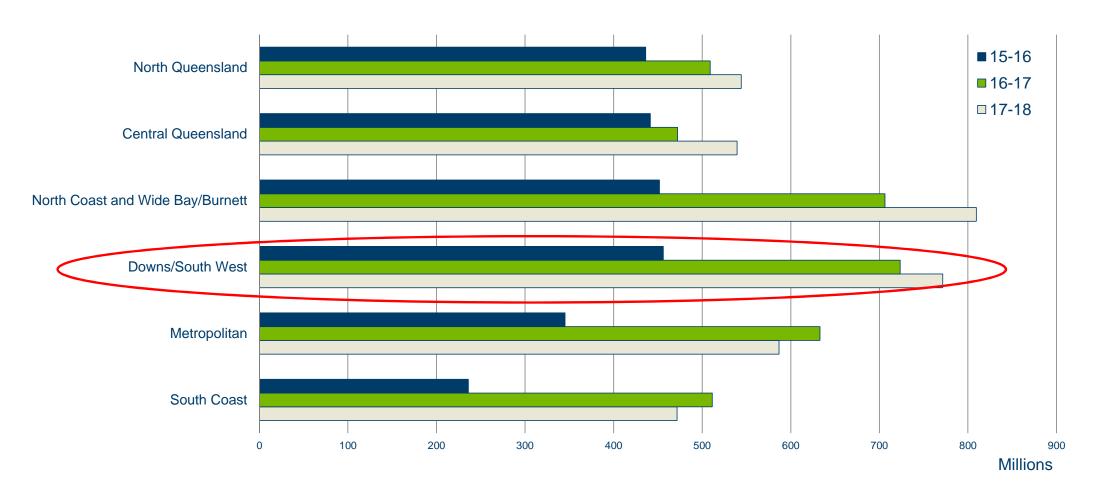
# Our region

Our opportunities and challenges

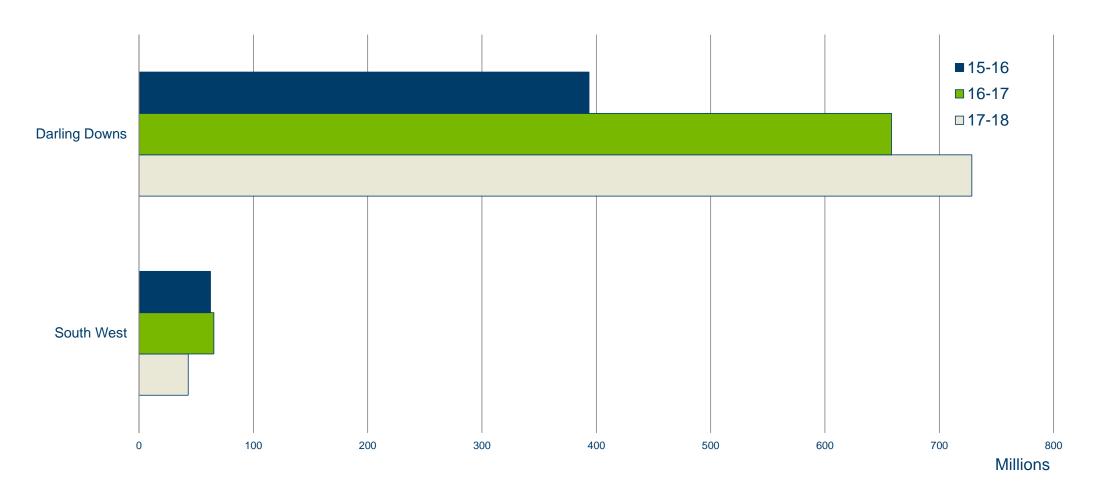




# Transport and Main Roads regional program values



### Downs/South West regional program values



### Our program

QTRIP funding allocation	2016-17	Four-year Total
Darling Downs District	\$658m	\$2,320m
South West District	\$65m	\$198m



### **Our projects**

### **Planning projects – Darling Downs District**

Project Name	Work Type	Procurement Method	Approx. quarter to be called	Est contract budget (\$'000)
Miles to Roma	Link plan	Restricted Tender	Q2 2017	50
Yarraman to Toowoomba	Bridge replacement Planning (Emu Creek)	Restricted Tender	Q1 2017	85
Toowoomba to Dalby heavy vehicle bypass	Options Analysis	Restricted Tender	Q2 2017	150
Gore Highway widen and rehabilitate (Wyaga Creek and approaches)	Planning	Restricted Tender	Q3 2016	110
New England Highway Access rationalisation	Planning	Restricted Tender	Q1 2017	60

### **Our projects**

### **Planning projects – Darling Downs District**

Project Name	Work Type	Procurement Method	Approx. quarter to be called	Est contract budget (\$'000)
Millmerran to Goondiwindi (strengthen and widen)	Stage 1 Planning (options analysis and business case)	Restricted Tender	Q2 2017	140
Toowoomba, Gatton and Crows Nest	Bus network study	EOI and Restricted Tender	Q1 2017	195
Carnarvon Highway (St. George – Surat)	Widen and strengthen planning	Restricted Tender	Q2 2017	80
Warrego Highway (Drillham to Palardo)	Planning and design pavement rehabilitation	Restricted Tender	Q4 2016	200

### Our program

#### Significant projects

#### **CONSTRUCTION**

- Toowoomba Second Range Crossing
- Toowoomba Oakey Stage 2 (Charlton Kingsthorpe)
- Dalby eastern access upgrade
- Dalby western access upgrade
- New England Highway safety upgrade
- Chinchilla rail crossing upgrade.

Significant construction project locations





## **Budget and scope Toowoomba Second Range Crossing**

265/18A/3

#### **Project Scope**

42 km of motorway including multiple interchanges and bridges

#### **Budget**

Programmed funding value – \$1.6 billion

#### **Background**

- PPP contract awarded to Nexus Infrastructure in August 2015
- Expressions of interest for sub-contract work may still be registered at: http://nexustsrc.com.au/jobs/apply-now/

### **Toowoomba – Oakey Stage 2 (Charlton – Kingsthorpe)**

### **Project location – Sheet 1**





### Toowoomba – Oakey Stage 2 (Charlton – Kingsthorpe)

**Project location – Sheet 2** 



### **Budget and scope** Toowoomba – Oakey Stage 2 (Charlton – Kingsthorpe)

265/18B/8

#### **Project Scope**

- Capacity improvements to Warrego Highway by extending the four laning a further 4 km west from Charlton
- Upgrade intersections with the highway to optimise traffic flow between the highway and side roads

#### **Budget**

Estimated contract value – \$82.5 million.

### **Toowoomba – Oakey Stage 2 (Charlton – Kingsthorpe)**

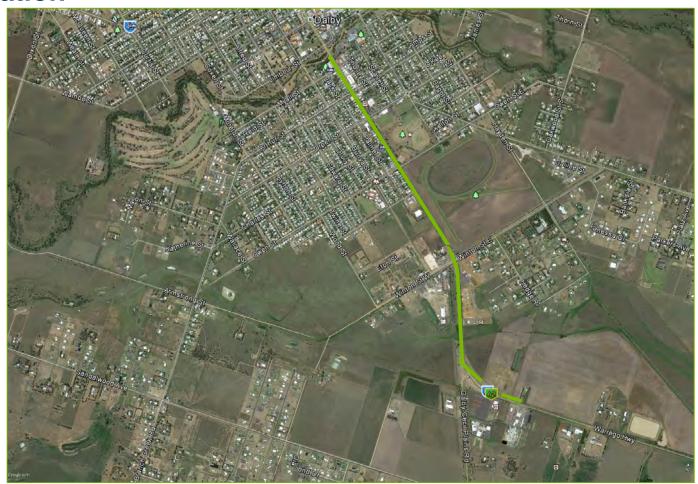
#### Risks and delivery mechanism

Risks	Delivery mechanism
Wet weather during construction	2 stage open tender – non-price
Maintaining safe property access and traffic management practices	Expression of Interest (12 August to 9 September 2016), then tender
	Pre-qualification level
	R4/B3/F150plus

Timetable	Date
Invitation to Tender	Q3 2016
Letter of Acceptance	Q4 2016
Complete construction	Q2 2018

### Dalby eastern access upgrade

### **Project location**



### **Budget and scope**

### Dalby eastern access upgrade

- Highway upgrade to improve intersection and access safety to the adjacent industrial precinct
- This project will be combined with the Dalby Western Access Upgrade to form one construction contract to the estimated value of \$85.8 million.

### Dalby eastern access upgrade

### Risks and delivery mechanism

Risks
Maintaining traffic flow, safe property access and traffic management practices
Constrained work site – multiple shallow public utility and plant
Wet weather during construction

#### **Delivery mechanism**

Two stage tender (expression of interest now open – closes 11 August 2016)

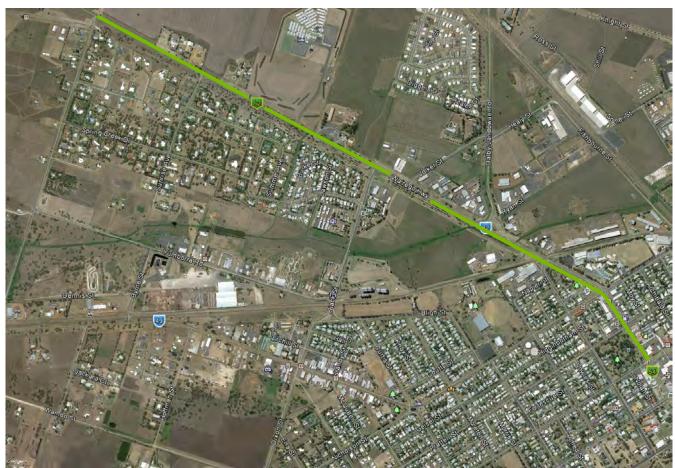
#### **Pre-qualification level**

R4/F100, A3

Timetable	Date
Invitation to Tender	Q3 2016
Letter of Acceptance	Q4 2016
Complete construction	Q1 2018

### Dalby western access upgrade

### **Project location**



## Budget and scope Dalby western access upgrade

#### 222/18C/8

- Highway upgrade to improve intersection and access safety to the adjacent industrial precinct
- This project will be combined with the Dalby Eastern Access Upgrade to form one construction contract to the estimated value of \$85.8 million.

### Dalby western access upgrade

#### Risks and delivery mechanism

#### **Risks**

Maintaining traffic flow, safe property access and traffic management practices

Constrained work site – multiple shallow public utility and plant

Wet weather during construction

#### **Delivery mechanism**

Two stage tender (expression of interest open – closing 11 August 2016)

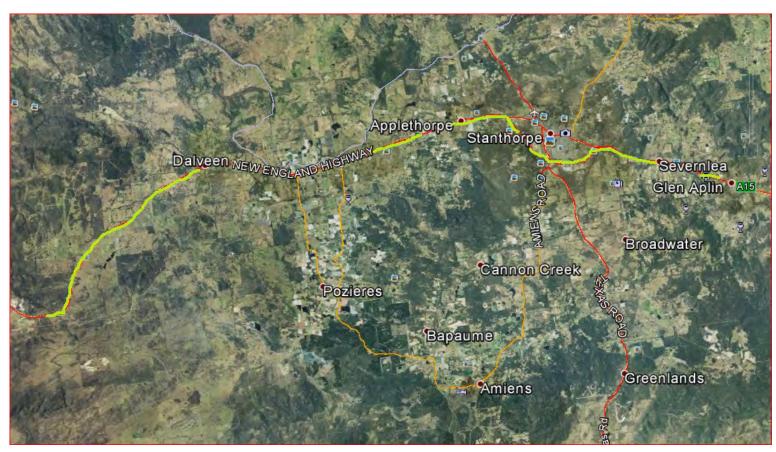
#### **Pre-qualification level**

R4/F100, A3

Timetable	Date
Invitation to Tender	Q3 2016
Letter of Acceptance	Q4 2016
Complete construction	Q1 2018

### New England Highway safety upgrade

### **Project location**



### **Budget and scope**

### **New England Highway safety upgrade**

#### 262/22C/3

- Highway widening upgrade to improve intersection safety and improve overtaking opportunities.
- Between Warwick and Stanthorpe (in sections 26.3 71 km), project will include:
  - overtaking lanes,
  - wide centre line treatment, and
  - intersection improvements
- Estimated contract value of \$9.3 million.

### **New England Highway safety upgrade**

### Risks and delivery mechanism

Risks	Delivery mechanism
Maintaining heavy vehicle traffic flow	Open market tender
Maintaining traffic flow, safe property access and traffic management practices	Pre-qualification level
Wet weather during construction	To be advised

Timetable	Date
Invitation to Tender	Q2 2017
Letter of Acceptance	Q2 2017
Complete construction	Q2 2018

### Chinchilla rail crossing upgrade, Warrego Highway



## **Budget and scope**Chinchilla rail crossing upgrade, Warrego Highway

#### 222/18C/6

#### **Project Scope**

- Capacity improvements to Warrego Highway on both approaches to the in-town signalised railway crossing
- Upgrade intersections with the highway, within the approaches to the rail crossing, to optimise traffic flow between highway and side roads

#### **Budget**

Estimated contract value – \$12 million.

### Chinchilla rail crossing upgrade

### Risks and delivery mechanism

Risks	Delivery mechanism
Traffic management to:	Open tender
<ul> <li>Maintain efficient through traffic flow on the</li> </ul>	
national highway	Pre-qualification level
<ul> <li>Maintain efficient access to adjacent households, businesses and hospital</li> </ul>	To be advised
Noise and disruption to local stakeholders	

Timetable	Date
Invitation to Tender	Q2 2017
Letter of Acceptance	Q3 2017
Complete construction	Q3 2018

### Thank you

# 2016-17 Transport System Planning Program Industry Briefing

Commences at 1:00pm